GIS WEBVIEWER TRAINING

GIS Department Jay Anderson, GISP - Transportation Planning and GIS Manager <u>andersonj@baycounty.net</u> (989)895-4064 Ryan Smith- Transportation Planner and GIS Technician <u>smithr@baycounty.net</u> (989)895-4245

Introduction

- The Bay County and Bay City FetchGIS Service is a web and mobile application developed to serve those interested in our community.
- The service provides access to Bay County and Bay City information through interactive mapping and information discovery tools.
- Information provided in the service includes geographic information system (GIS) data managed as map layers like parcels, transportation and imagery, in addition to land information maintained by the Bay County Equalization Department and Treasurer's Office.



Map Basics

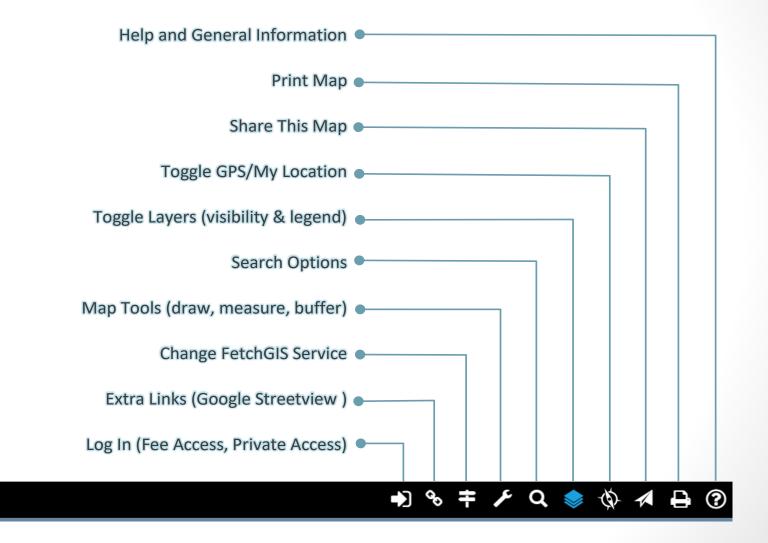
Overview Map



- Zoom In Click and drag the mouse over an area, then release to zoom in. The smaller the drawn box, the further the map will zoom in.
- Zoom Out Click and drag the mouse over an area, then release to zoom out. The smaller the drawn box, the further the map will zoom out.
- Original Zoom Returns map to the original view.
- Zoom Previous Returns the map display to the pervious view after a zoom action has been preformed.
- Zoom Next Returns the map display to the pervious view after a Zoom Previous action has been preformed.
- **Pan -** Click and drag map display to change location.
- Incremental Zoom Zoom controls located just left of the Navigation Toolbar used to zoom in (+) or zoom out (-) one level.

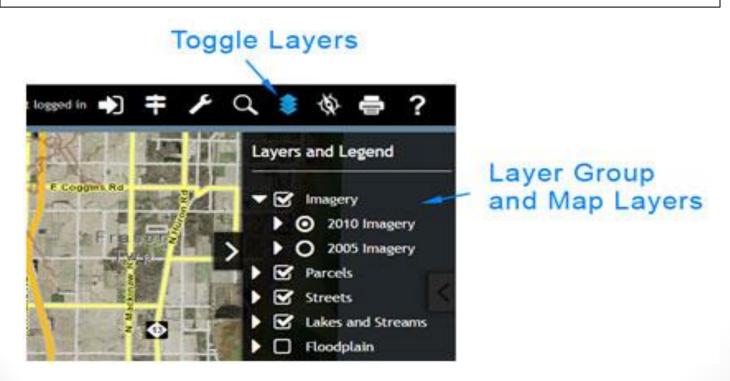


Map Basics



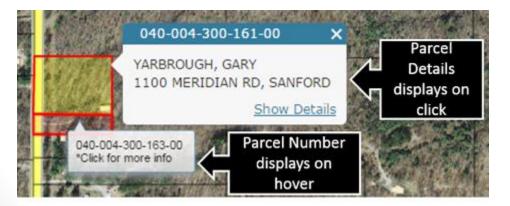
Layers

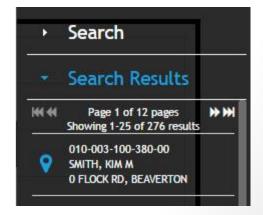
- Imagery (2005, 2010, 2015)
- Parcels
- Informational: Streets, Floodplain, Wetlands, Points of Interest, Parks, Trails, Schools, Public Safety, Voting
- What would you like to see?

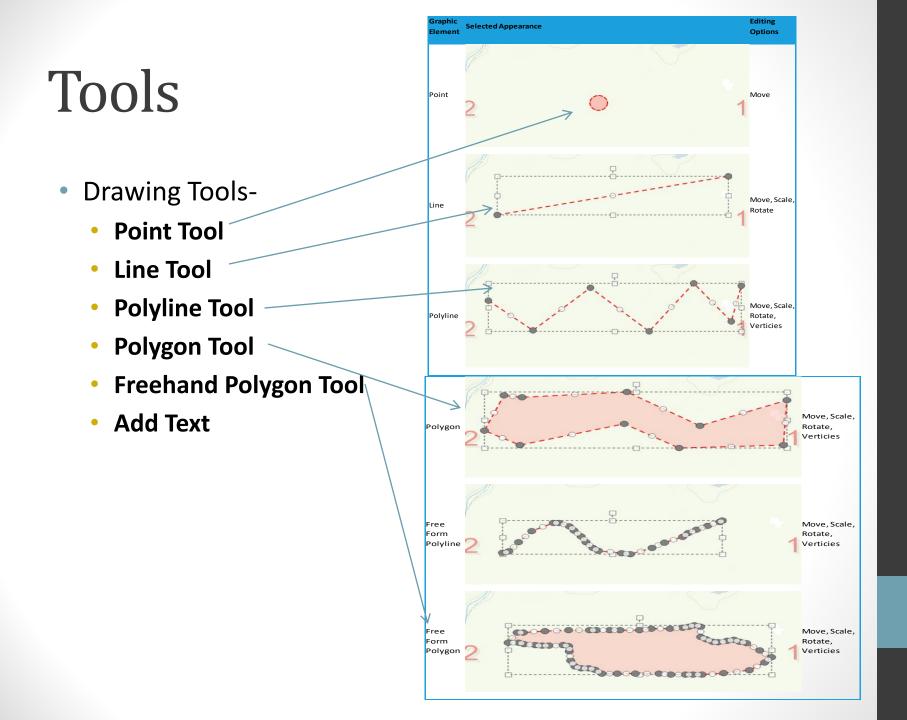


How to Search

- Parcel Search- need 14 digit parcel number
- Owner Name- will produce a list of owner with the name in bay county- e.g. search Stark and get 27 results in Bay County
- Street Address- Address name and number can be case and spelling sensitive- e.g.. Spelling out 9th street such ninth street
- Road Intersection- looking for a intersection between streets
- Coordinate Search- decimal degrees (-83.902, 43.580)







Tools

- Measurement Tool-
 - Location- Gives Degree and Long/Lat point information
 - Distance- Calculates distance from selected point to point
 - Area- Must double right click to complete area
- Buffer Tool- Create a buffer zone
 Of a certain distance around selected
 Area or parcel
- Miscellaneous Tools- A tool that

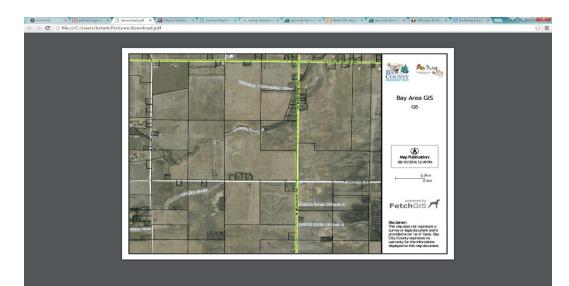
Allows users to change from aerial data from 2005, 2010, and 2015

Printing

The following options can be modified for a Map:

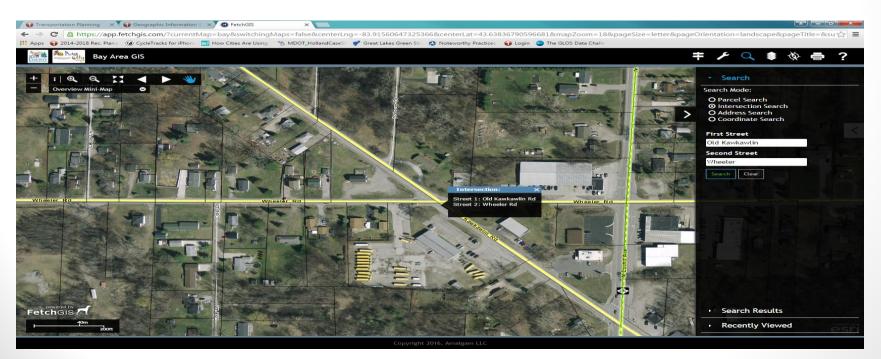
- **Title** Enter a new Map Title in the input box.
- **Subtitle** Add a Subtitle by entering text in the Subtitle input box.
- **Paper Size** Select between Letter and Legal for paper size.
- Paper Orientation Select Landscape or Portrait.
- North Arrow Select a North Arrow to be used in the Map.

Then Generate the PDF map for printing or print from page

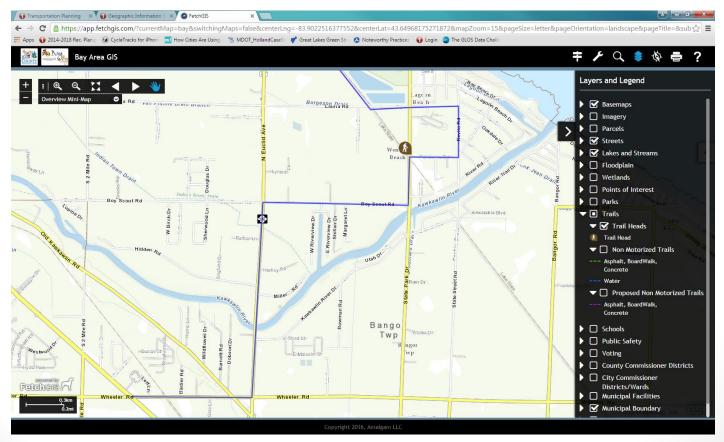


Creating a map of a new projected trail and the locating the adjacent home owners impacted by the trail

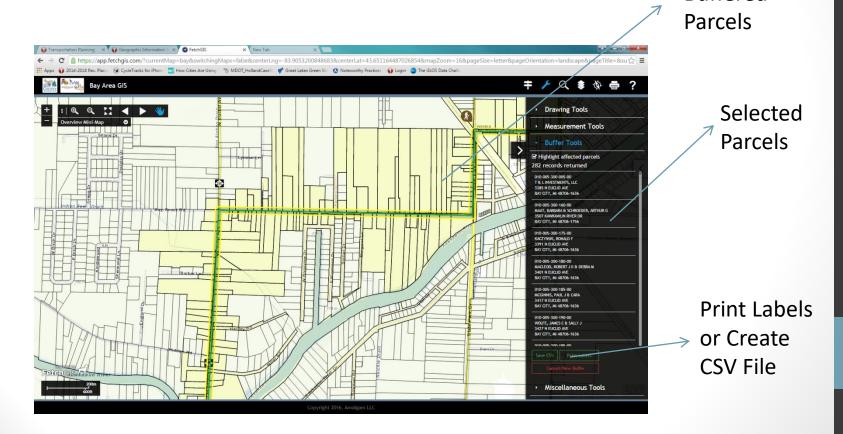
- Find Location by either zooming into the subject area or use the search tool.
- Creating a trail from the corner of Old Kawkawlin Road and Wheeler Road to Bay City State Park



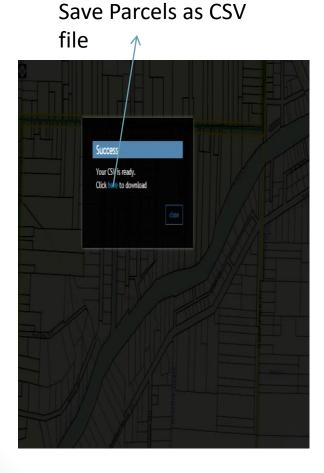
 Create Trail poly-line using drawing tools- Tip can hold down right mouse button to move map and use scroll to zoom in and out, while creating line



- Using buffer tools to create 50 foot buffer around created polyline- first select route then click run
- Will generate a list of affected Parcels



Buffered

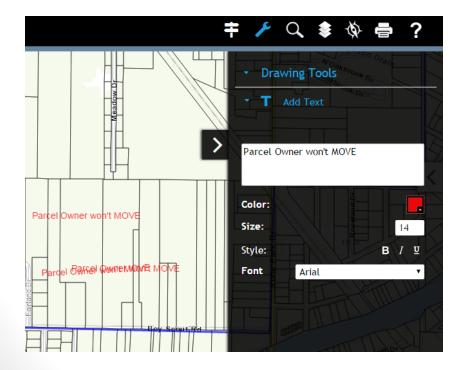


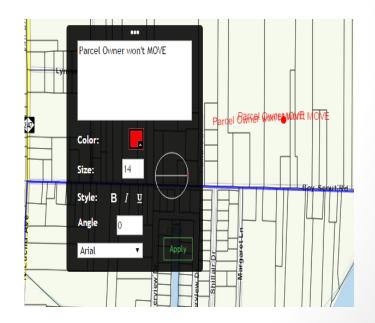
Labels created from Selected Parcels

🖶 🖾		≪ 1 of 10 ≫
T & LINVESTMENTS, LLC	MAAT, BARBARA & SCHROEDER, ARTHUR G	KACZYNSKI, RONALD F
3385 N EUCLID AVE	3507 KAWKAWLIN RIVER DR	3391 N EUCLID AVE
BAY CITY, MI 48706-1636	BAY CITY, M 48706-1756	BAY CITY, MI 48706-1636
MACLEOD, ROBERT J II & DEBRA M	MCGINNIS, PAUL J & CARA	WOLFE, JAMES C & SALLY J
3401 N EUCUD AVE	3417 N EUCUD AVE	3427 N EUCUD AVE
BAY CITY, MI 48706-1636	BAY CITY, MI 48706-1636	BAY CITY, MI 48706-1636
JOHNROE, JEANNETTE J; JACKSON,	MILITELLO, BRIAN J	WHEELER, AGNES,MARTHA&FRANCES
3429 N EUCLID AVE	3435 N EUCLID AVE	3441 N EUCUD AVE
BAY CITY, MI 48706-1636	BAY CITY, M 48706	BAY CITY, MI 48706-1636
SMITH, ALBERT O JR	SCOTT, DAN & KIMBERLY L	STANLEY, DON
3445 N EUCLID AVE	3455 N EUCLID AVE	2435 WHEELER RD
BAY CITY, MI 48706	BAY CITY, M 48706	BAY CITY, MI 48706
HOFFMAN, ROBERT B	JABLONSKI, MILDRED J	GRTS, LLC
3051 W. RIVERVIEW DR	3483 N EUCLID AVE	3804 E OLD PINE TRAIL
BAY CITY, MI 48706	BAY CITY, MI 48706-1636	MIDLAND, MI 48642
BRENTWOOD ESTATES MHP LLC	HOLM, ANNE L	NATIONAL DJS LOGISTICS, LLC
3278 BRENTWOOD DR	108 ENGLEHARDT DR	PO BOX 398
BAY CITY, MI 48706	BAY CITY, MI 48706-2814	KAWKAWLIN, MI 48631-0398
ALARM MANAGEMENT PROPERTIES LLC	SUMMERS, WESLEY E	REINKE, DENNIS H & BONNIE J
7241 FENTON RD	3209 WHEELER RD	134 DOUD RD
GRAND BLANC, MI 48439-8961	BAY CITY, MI 48706	KAWKAWLIN, MI 48631-9771
TAYLOR, MADONINA L	OGALICAWNING (INDIAN) CHURCH	CUNNINGHAM, JEANETTE M
3515 MILLER RD	3217 N EUCLID AVE	3207 N EUCUD AVE
BAY CITY, MI 48706-1319	BAY CITY, M 48706-1330	BAY CITY, M 48706-1330
-		Copyright 2016

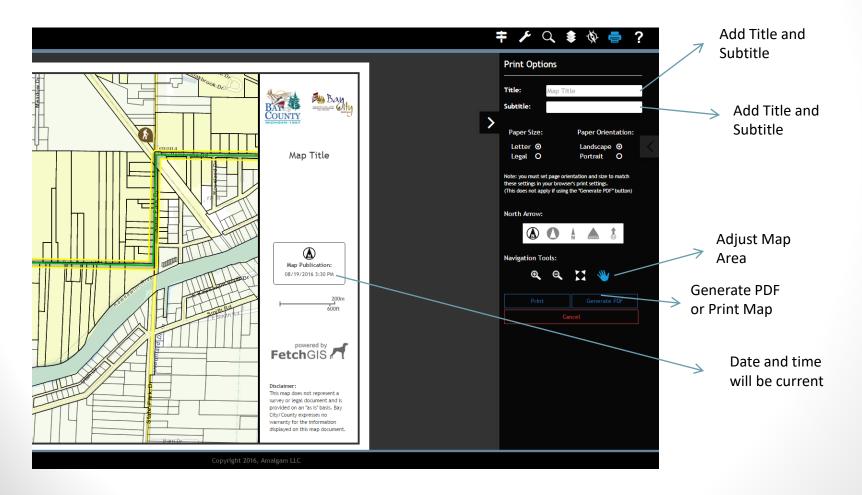
Insert Text for Map production using Add Text

- Add Text options will appear and once completed just select where the text goes
- Once on map can select again to edit text

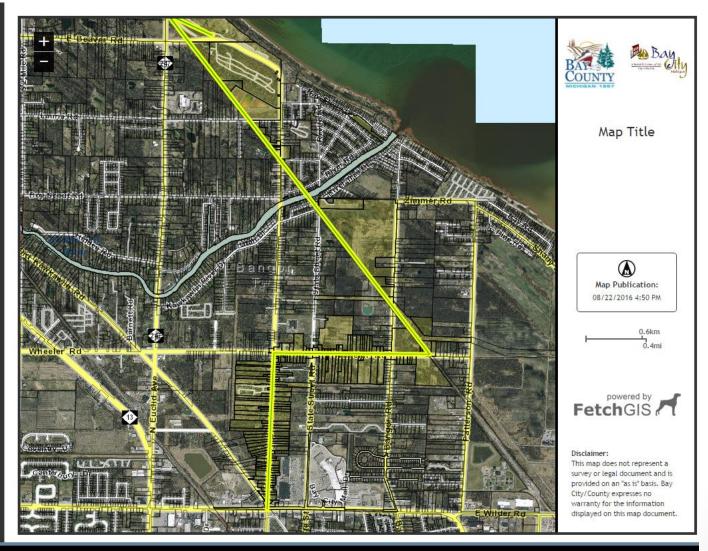




Printing route on Fetch



Finished PDF Map



Copyright 2016, Amalgam LLC